



# **LIVEABLE STREETS** OLD FORD ROAD WEST

Liveable Streets is a multi-million pound borough-wide street and public space improvement programme. It aims to improve the look and feel of public spaces in neighbourhoods across the borough and make it easier, safer, and more convenient to get around by foot, bike and public transport. Tower Hamlets would like to hear your views on the proposals for the Old Ford Road West project area.

We've listened to your concerns on issues including:

- The volume and speed of vehicles in residential streets, impacting safety, air and noise pollution.
- The need for better, cleaner and greener public spaces.
- Hostile environment for pedestrians and cyclists.

This booklet contains our proposals to help tackle these problems. Let us know what you think before 11.59pm on **Sunday 20 December 2020.** 

**Coronavirus**: Please refer to page **4** for details on our response to the pandemic.



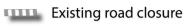
MAYOR OF Tower Hamlets

www.towerhamlets.gov.uk/liveablestreets



LEGEND: Scheme 1 area	
Scheme 2 area	
Scheme 3 area	
Existing one-way	

(.<u>\*</u> Existing crossing



- Existing schools
- Existing school street

Proposed two-way

Proposed one-way with contraflow cycling



Proposed tree

- Proposed road closure

Proposed street lighting improvements

Proposed contraflow cycling



Proposed school street



Proposed school initiative



Proposed new/upgraded crossing



Proposed pavement widening



Proposed walking and cycling crossing improvements

Proposed streetscape improvements



Proposed speed table



Proposed speed humps

Proposed public space (no motor vehicle access)

### SCHOOLS:

- 1 Excellence Christian School
- 2 Scallywags
- 3 Mowlem Primary School
- 4 St Elizabeth Catholic Primary School
- 5 Raine's Foundation School
- 6 St John's Church of England Primary School
- 7 Gatehouse School
- 8 Globe Primary School
- 9 Bonner Primary School

### **OLD FORD ROAD WEST**

### **Our response to Coronavirus**

The council is working with its partners across Tower Hamlets to help tackle the spread of the virus and to make sure that residents, particularly those most vulnerable, are given all the support they need. Visit www.towerhamlets.gov.uk/ coronavirus for information and advice.

While our frontline resources are focused on the response to the virus, work on other council programmes is continuing. The majority of our staff are working remotely, including the Liveable Streets team. Social distancing measures will mean we have to change the way we engage with residents but we have adopted new ways to do this remotely so that you can continue to shape the positive changes happening in your area.

Coronavirus has given a new urgency to the question of how we share our public spaces and how we can champion walking and cycling and the safe use of public transport. For these reasons, there has never been a more important time to move forward with this project.

### What's happened so far?

During the early engagement period in March 2020, you gave your feedback through an online survey, interactive map and drop-in sessions. More than 500 comments were generated from across the interactive map and survey.

We held online co-design workshops with more than 40 residents across four workshops. Three of these were held in July, and an additional workshop was held in September due to demand where the project team worked together with the community to develop these proposals. They also held meetings with Tenant and Resident Associations, community groups, stakeholders and businesses in the area.

### What is being proposed?

Four schemes have been developed to improve walking and cycling, create better public spaces, discourage through-traffic and improve air quality.

We are proposing traffic changes and calming measures to make local streets safer for everyone. This includes crossing improvements, better street lighting, tree planting and school streets.

The map on pages 2-3 shows an overview of the project area and proposals.

### Why are these proposals important?

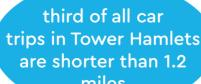
Every day thousands of vehicles are travelling through the area and not stopping. These vehicles are contributing to the already unacceptable levels of air pollution on your streets, outside your schools and around your local shops.

These proposals are also planned to work together with the approved Bethnal Green scheme and proposed changes in the Bow Liveable Streets area.

This scheme in the Old Ford Road West area will provide essential links by creating improved active travel routes for everyone.

The Liveable Streets proposals will help improve road safety, public spaces, and air quality. However to achieve this some local residents who want to drive may have to travel longer distances.

All properties will still be accessible by vehicle. but people will also have greater choice on how they get around by removing barriers to walking and cycling.



Α

miles

You Said: "Crossings are needed to control pedestrian routes into Victoria Park."

### **SCHEME 1**

are key walking and cycling routes to and from the area including local schools, Victoria Park and Mowlem Children's Centre.

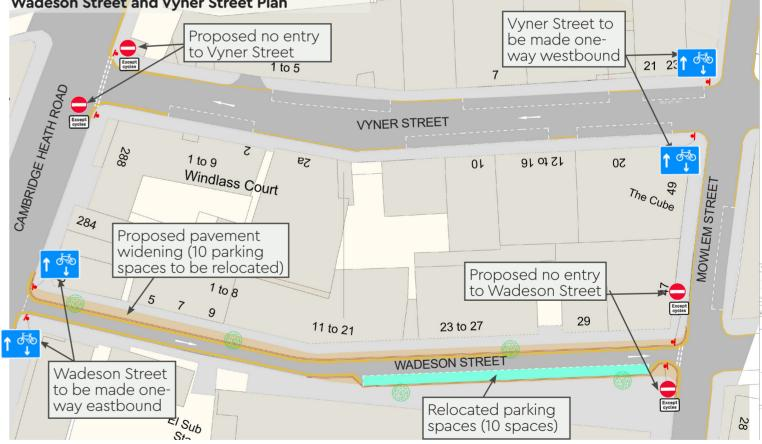
### PEDESTRIAN IMPROVEMENTS

We are proposing to widen the pavement on Wadeson Street and improve the crossing for wheelchair users and those with pushchairs.

By narrowing the junction with Cambridge Heath Road we can reduce the crossing distance and slow vehicles entering the street.

You Said: "Tree planting on Wadeson Street would be welcome to improve the air quality and to improve the feel of the place."

### Wadeson Street and Vyner Street Plan



#### TRAFFIC CALMING ON SEWARDSTONE ROAD PUBLIC SPACE IMPROVEMENTS

We want to improve safety for pedestrians and We also want to improve the look and feel of the motorists on Sewardstone Road by improving the area, by introducing tree planting on Wadeson existing speed humps. We are proposing speed Street. Mowlem Street and Lark Row. humps which extend fully across the carriageway to slow vehicles.

#### You Said:

"Bishops Way has speeding. rat-running vehicles with pinch points that make it scary to cycle along here. Suggest closing this road and/or removing pinch points."



## **SCHEME 2**

We want to make walking and cycling one of the easiest ways to get around the area, especially to and from Victoria Park and the nearby schools.

By reducing the high volumes of cut-through traffic which currently use Bishops Way and Sewardstone Road we can create a safer and more pleasant experience for pedestrians and cyclists.

### **TRAFFIC CHANGES**

To prevent vehicles from using your neighbourhood as a short-cut, a closure is proposed on Sewardstone Road, east of its junction with Bishops Way near the entrance to Victoria Park.

With the proposed closure on Sewardstone Road. traffic is likely to seek alternative cut-through routes. In order to stop this from happening and protect walking and cycling routes for residents and young children travelling to school, work and public transport, we are proposing road closures on Russia Lane, Robinson Road and Bonner Road. It is also proposed to make St James's Avenue

We want to slow vehicles using Sewardstone Road and Old Ford Road by introducing additional speed humps and raised tables.

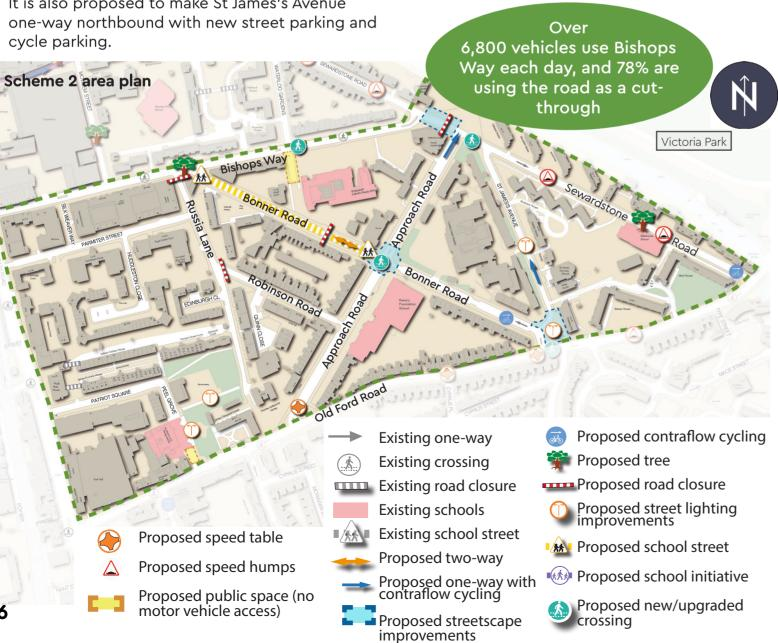
#### WALKING AND CYCLING IMPROVEMENTS

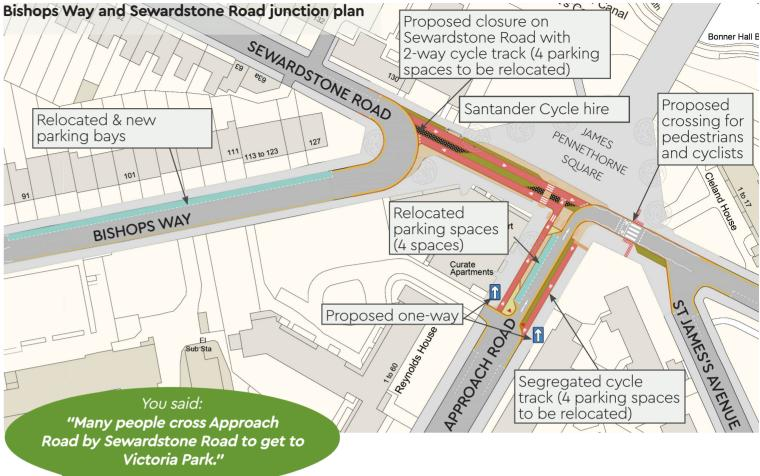
We want to create a safer pedestrian and cycle environment by improving the existing crossings.

We are proposing to add a cycle crossing across Sewardstone Road from the park to Approach Road and Bishops Way. This reduces the conflict between vehicles, pedestrians and cyclists. Contraflow cycling will be permitted on Sewardstone Road.

We are also proposing to introduce raised crossings at the Bonner Road and Approach Road junction to make pedestrians more visible to drivers, and encourage slow traffic speeds. This is a key route for children and parents walking, cycling and scooting to school.

A new contraflow cycle lane is also proposed on Bonner Road between Approach Road and Old Ford Road.





#### PUBLIC SPACE IMPROVEMENTS

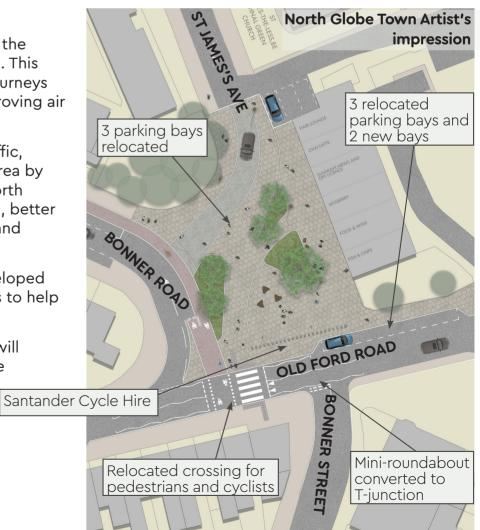
We are proposing a transformation of the central part of the Old Ford Road area. This will reduce the daily through-traffic journeys of drivers who don't stop locally; improving air quality and road safety.

But, we don't just want to remove traffic, we propose investing heavily in this area by creating a new public space at the North Globe Town Square with tree planting, better lighting, where people can stop rest and spend time.

If agreed, the final design will be developed with the Designing Out Crime Officers to help deter anti-social behaviour.

The relocated and new parking bays will become short-stay bays to discourage loitering.





### **SCHEME 3**

### WALKING AND CYCLING IMPROVEMENTS

To create a cycle and pedestrian friendly environment and prevent Bonner Street from being used as cut-through from Old Ford Road to Roman Road, a road closure is proposed at the junction of Bonner Street and Roman Road.

These proposals will improve road safety, air guality, and reduce noise pollution on this popular Green Road, and pending the proposed closure route to and from the Bonner Primary School.

A short section of a two-way cycling track along Roman Road will provide an important link to allow continuity to Morpeth Street. Morpeth Street will become exit only at the junction with Roman Road. These proposed changes will allow for key north/south cycle connections into and out of the area, particularly those cycling to or from Victoria Park. Improvements to Morpeth Street will be considered as part of future schemes in the Mile End West Liveable Streets area.

### **TRAFFIC FLOW**

By implementing a closure at the junction of Bonner Street and Roman Road, we can replace the signals with a cycle and pedestrian crossing. This will also help improve traffic flow along Roman Road.

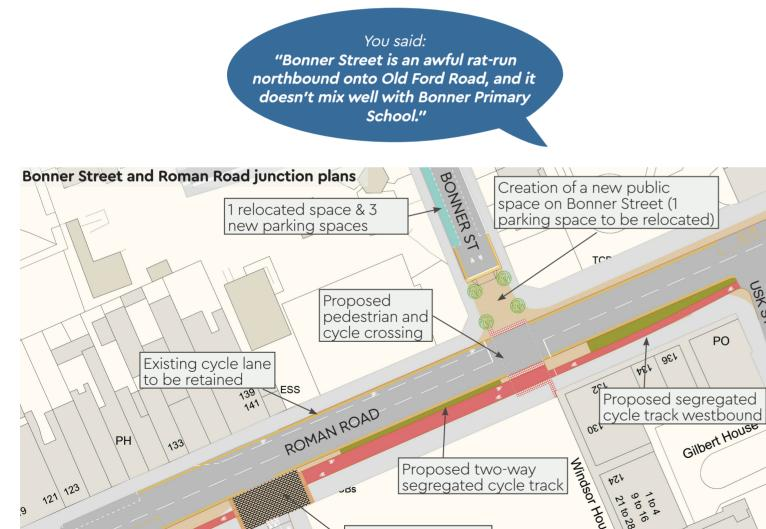
With closures being implemented on Old Bethnal of Skew Bridge, it is expected that traffic volumes will decrease on Old Ford Road, and allow for safer local journeys.

### PUBLIC SPACE IMPROVEMENTS

The closure of Bonner Street means we can invest in extra greenery and tree planting in this area. This will tie into the market space and improve the look and feel of the area.

We are also proposing additional parking spaces at the southern end of Bonner Street.

House



Proposed

continuous crossing

211

155 118

MORPETHST

Proposed floating

of <sup>on 7</sup> cycle track



### **TRAFFIC CALMING**

On Old Ford Road, we have proposed to implement traffic calming improvements including new speed tables replacing some of the existing pavement build-outs to ensure a safer environment for everyone.

To enable safer pedestrian crossing facilities by reducing the speed of vehicles, it is proposed to introduce a raised speed table at the Approach Road and Old Ford Road junction. A speed table at the junction of Cyprus Street and Old Ford Road is also proposed.

We are also proposing to convert the miniroundabout at Bonner Street and Old Ford Road In addition, we propose to permit contraflow to a T-junction and relocate the crossing to cycling on Globe Road to ensure a safe and convenient route for cyclists. increase the safety of pedestrians and cyclists.



**Current situation at Bonner Street** and Old Ford Road roundabout

### PUBLIC SPACE IMPROVEMENTS

Improvements at Victoria Park Square near Museum Gardens and the South end of Globe Road to declutter, provide more cycle parking and planting are also part of our proposals to enhance the area.

### WALKING AND CYCLING ROUTES

There are also places that you told us felt unsafe walking through due to anti-social behaviour or inadequate lighting, so we are proposing lighting improvements on Peary Place, the walkway between Cyprus Street and around North Globe Town Square.



You said: "A simple T-junction would be better and more intuitive."

> You said: "Please allow cycles to travel southbound on Globe Rd."

## **SCHEME 4**

As part of our ongoing commitment to reduce emissions around schools, we are proposing to introduce further School Streets initiatives in the area.

School Streets enable streets to be closed to motor vehicles either permanently or during morning and afternoon times on each school day to allow children, parents, and staff to get to and from school via walking, cycling or scooting in a safe, healthy environment.

### SCHOOL STREETS

Roads outside schools will be closed to motor vehicles between 8:30am to 9:15am in the morning and 3:00pm to 3:45pm in the afternoon. This will enable children and parents to arrive and leave the schools safely and encourage more active travel.

Enforcement of school street restrictions will be done via Automatic Number Plate Recognition (ANPR) cameras. Access for residents and businesses of those streets, school staff, blue badge users, SEND pupils and emergency services We have proposed a School Initiative next to will be allowed if the vehicle is registered for an exemption, which can be requested free of charge using a form online.

If you would like further information on Tower Hamlets School Streets initiatives, please visit: www.towerhamlets.gov.ulk/schoolstreets

### ST ELIZABETH ROMAN CATHOLIC PRIMARY **SCHOOL**

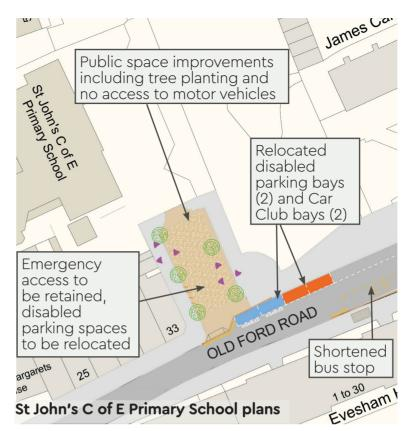
This proposed school street includes the timed closure of Bonner Road to vehicles and permanent closure of Waterloo Garden's south of Bishops Way to become a public space. This provides a great opportunity for the school cohort to get involved in the design.

We will relocate the 3 parking spaces on this road to Bishop's Way and use the space to install new secure cycle parking for both residents and students of the school. Overall there will be no net loss of parking across the scheme.

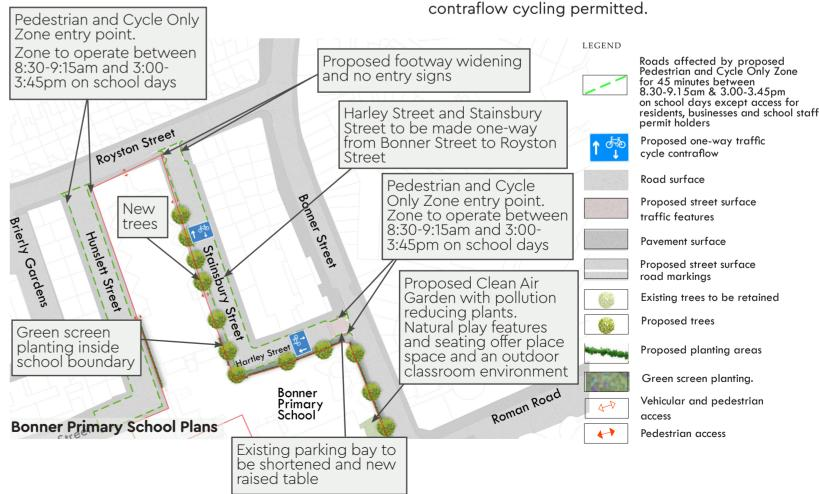
You said: "Vehicles are still stopping and idling on the school run causing congestion."

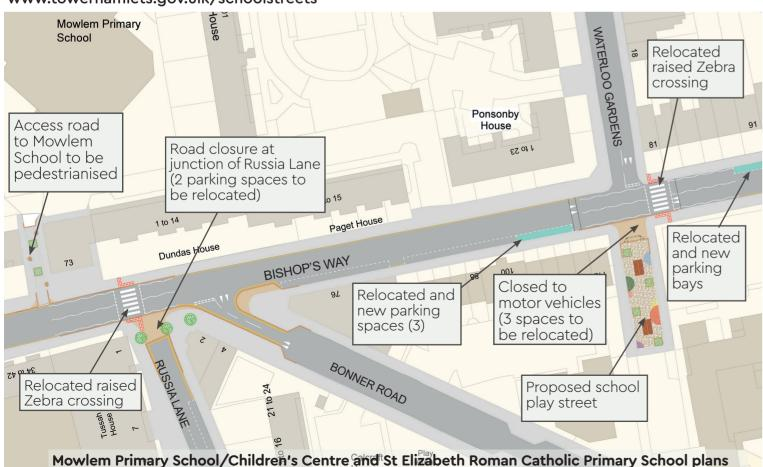
### MOWLEM PRIMARY SCHOOL/CHILDREN'S CENTRE

the Bishop's Way Islamic Centre, which would include a closure of the short stretch of road outside the centre just off Bishop's Way, as well as a proposed cycle hangar. These proposals will aid current social distancing guidelines outside the school for pick up and drop off times.



You said: "School Streets are a fantastic initiative, please make them look nice and community friendly."

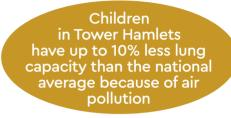




### ST JOHN'S CHURCH OF ENGLAND PRIMARY **SCHOOL**

We are proposing the closure to part of Peel Grove to vehicles with public realm improvements, street lighting and new cycle parking to provide a safe and pleasant space for parents, caregivers and students.

Emergency access to the school will be retained and the existing disabled bays relocated to Old Ford Road.



### **BONNER PRIMARY SCHOOL**

As part of Tower Hamlets School Streets programme outside Bonner Primary School. Hunslett Street, Hartley Street (west section and section from school to dead end) and Stainsbury Street will be made pedestrian and cycle only zones between 8.30am-9.15am and 3.00pm-3.45pm on school days. Hartley Street and Stainsbury Street will be made one-way northbound for vehicles to allow space for footway widening, trees to be planted and contraflow cycling permitted.

# LIVEABLE STREETS HAVE YOUR SAY

Your views are important to us. We want everyone who lives, works and studies in the Old Ford Road West area to have their say on the proposed changes by 11.59pm on **Sunday 20 December 2020**.

Have your say by filling out the survey attached to this booklet, or to fill it out online please visit:

talk.towerhamlets.gov.uk/LSOldFordRoadWest

If you require information in another format or have any further questions about Liveable Streets Old Ford Road West, please email, phone or write to us at:

LiveableStreets@towerhamlets.gov.uk

**0203 092 0401** (weekdays, 9am – 5pm)

Liveable Streets 6th Floor Mulberry Place PO Box 55739 5 Clove Crescent London E14 2BG



If you require this leaflet to be translated into Bengali, you will be able to contact an interpreter over the phone during the consultation period. Please refer to our project webpage for more information when this service is available.



